

# WELCOME!



#### Thank you for joining us tonight.

#### Thomas Lineer

U.S. Army HQDA/ODCS G-9 Base Realignment and Closure (BRAC) Environmental Coordinator (BEC)

Penny Reddy and Dan Groher U.S. Army Corps of Engineers -New England District

Andy Vitolins, Julee Jaeger, Steven Perry, and Sue Tauro SERES-Arcadis JV Team Our Invited Speakers from Fort Devens:

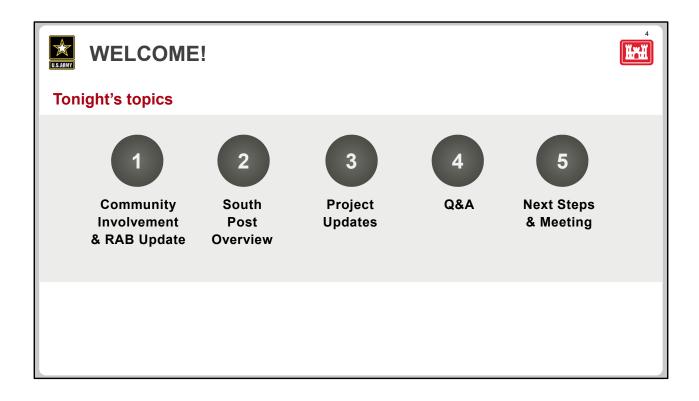
Morgan M. McGrath, P.E., Chief, Environmental Division, U.S. Army Garrison Fort Devens

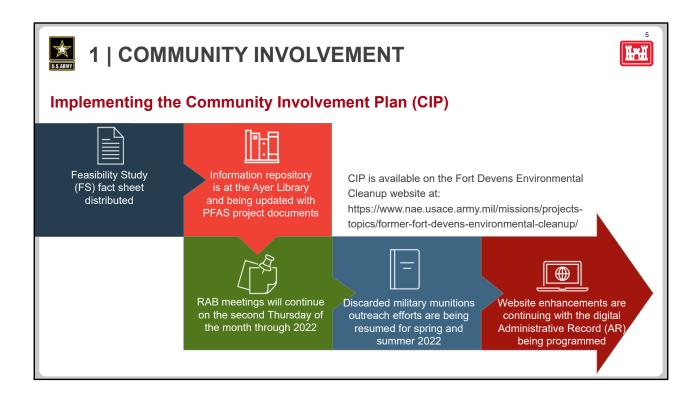
Zygmunt V. Osiecki, Environmental Protection Specialist, U.S. Army Garrison Fort Devens

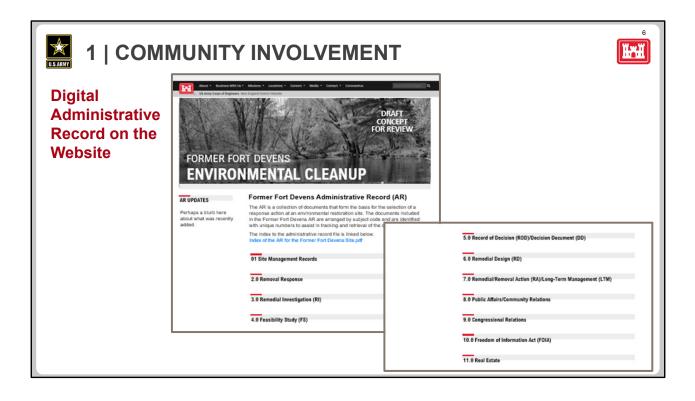
Dabra I. Seiken, Engineering Technical Lead, U.S. Army Corps of Engineers

Our Community Board Members:


Julie Corenzwit Amy McCoy Dave McCoy Chris Mitchell Laurie Nehring Alix Turner







### 1 | RAB ACTIVITIES



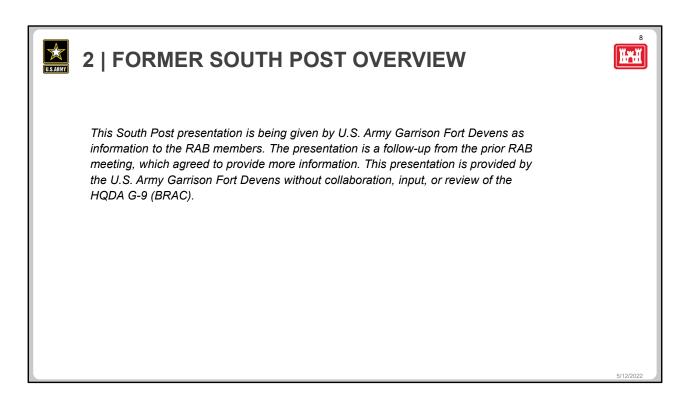
#### **RAB Business Meeting**

 Held on April 5, 2022 to continue process of getting organized, set a meeting frequency, and develop mission and operating procedures 7

ĬŦĬ

#### **RAB Board Member Visit**

- Held on April 28, 2022 to Moore Army Airfield and Shepley's Hill Landfill
- Reviewed site features, past work, and upcoming activities
- Also attended by MassDEP and MassDevelopment



### 2 | FORMER SOUTH POST OVERVIEW





### South Post Impact Area (SPIA)

The SPIA is located within the 4,800-acre Devens Reserve Forces Training Area (DRFTA) [also known as South Post].

The SPIA is, and will be for the foreseeable future, an active weapons and ordnance discharge area used by the Army, the Massachusetts National Guard, and nearby law enforcement agencies for training purposes.

The SPIA monitored area is a 964-acre area that includes four AOCs: 25, 26, 27, and 41, each with a unique use and history of ordnance use.

- AOC 25 Explosive Ordnance Disposal (EOD) Range used periodically for detonation of waste ordnance
- AOC 26 Zulu Range 1 [demolition training] and Zulu Range 2 [hand grenade familiarization training]
- AOC 27 Hotel Range[machine guns training], and
- AOC 41 Formerly used as a landfill consisting of non-explosive military and household debris.

Investigations performed at the SPIA have documented the presence of explosives, metals, and perchlorate in soil and groundwater at AOCs 26 and 27.

### 2 | FORMER SOUTH POST OVERVIEW

### **SPIA Record of Decision (ROD)**

- ROD was issued for the SPIA in July 1996 (Horne Environmental Services, Inc., 1996).
- "No Action" was selected as the remedy for surface water, sediment, and soils at AOCs 25, 26, and 27; AOC 41 groundwater; and the "SPIA monitored-area" groundwater.
- The remedy did not include any formal remedial action but did include Long-Term Monitoring (LTM) activities and an Integrated Natural Resources Management Plan (INRMP).
- Annual LTM and reporting began post-ROD in 1997.
- The effectiveness of the "No Action" remedy has been evaluated in Five-Year Review Reports, and sampling conducted at the four SPIA AOCs (25, 26, 27, and 41) has been revised over time based on comprehensive reviews of the LTM results.

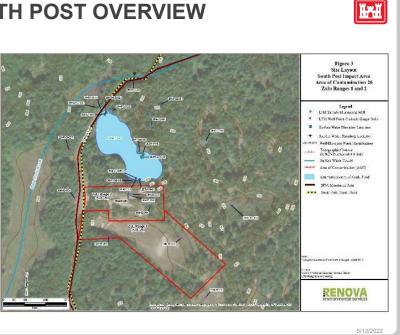
10

ĬH

## 2 | FORMER SOUTH POST OVERVIEW

### AOC 26 – Zulu Ranges

- Semi-Annual Sampling
- May 4 Monitoring Wells & 5 Surface Water Sampling Locations
- November 11 Monitoring Wells & 5 Surface Water Sampling Locations
- At the kettle pond located adjacent to Zulu Ranges 1 and 2, water inflows consist of groundwater converging flow and precipitation (direct into the pond and runoff within pond watershed).
- Water outflows from this pond include groundwater diverging flow, evaporation, and surface water discharge through the culvert located at the northwestern end of the pond and below Firebreak Road to Slate Rock Brook.



11


### 2 | FORMER SOUTH POST OVERVIEW

### AOC 27 - Hotel Range

- Biennial (every other year) Sampling of 4 monitoring wells in November [next November 2022]
- A proposed renovation to reorient the Hotel Range is currently in the permitting and construction contract solicitation phase
  - While most planned construction activities are slated to occur outside the SPIA Monitored Area, some tree clearing and site work (regrading) could take place within the area of AOC 27.
  - The current network of monitoring wells will not be impacted by the planned construction and reconfiguration.



12



### 2 | FORMER SOUTH POST OVERVIEW

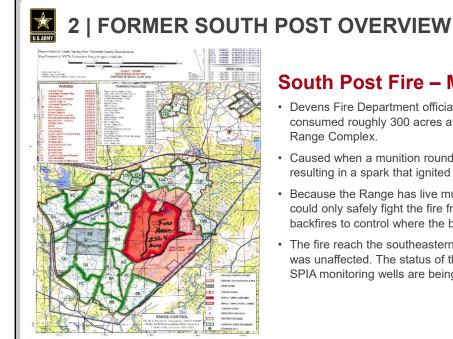
### South Post Monitoring (SPM)

- A subset of monitoring wells within the SPIA monitored-area to monitor the potential migration of COCs from individual AOCs.
- South Post Monitoring (SPM) Wells Annual Sampling in November.
- No historic evidence exists to show that contaminants detected in groundwater within the SPIA pose a threat of migration to/or impact on drinking water wells located beyond the SPIA Monitored Area.



14

Ĭĸĭ

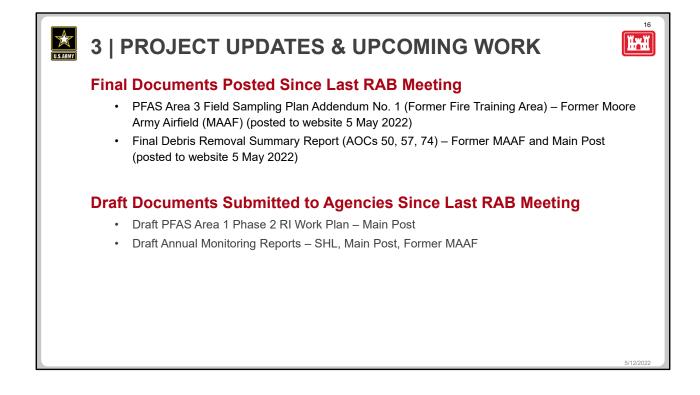


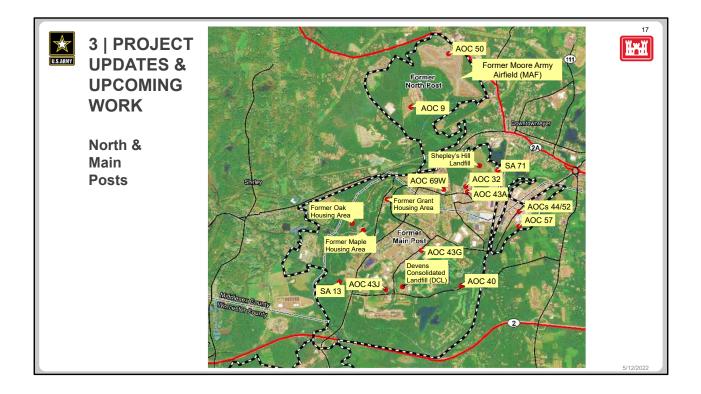
### South Post Fire – March 21, 2022

· Devens Fire Department officials estimate the flames consumed roughly 300 acres at the Fort Devens South Post 15

Ĭĸĭ

- Caused when a munition round struck a metal object, resulting in a spark that ignited dried brush.
- Because the Range has live munitions on it, firefighters could only safely fight the fire from the roadways and light backfires to control where the blaze could spread.
- The fire reach the southeastern side of AOC 27, but AOC 26 was unaffected. The status of the remaining AOCs and the SPIA monitoring wells are being evaluated.





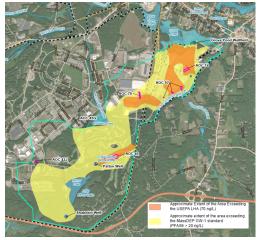
#### 

## 3 | PROJECT UPDATES & UPCOMING WORK

#### **Former Main Post Updates**

- Area 1 Phase 2 PFAS RI Work Plan
  - Submitted to EPA and MassDEP on March 2, 2022
  - Work Plan overview call held with EPA and MassDEP on March 23, 2022
  - Groundwater model overview call held with EPA and MassDEP on March 24, 2022
- Supplemental Remedial Investigations (AOCs 69W, 57, 43G)
  - Received follow-on comments on Draft AOC 69W Work Plan on April 15, 2022
  - Responses to comments and work plan revisions in May 2022

#### PFAS Groundwater Operable Unit Area 1



19

Ĭ

### **3 | PROJECT UPDATES & UPCOMING WORK**

#### Former Main Post Updates (continued)

- Land Use Control Implementation Plans (LUCIPs, AOCs 44/52, AOC 69W, SA 71)
  - LUCIP Work Plan approved and draft LUCIPs being prepared
- Long-Term Monitoring
  - Draft 2021 Annual Report submitted to EPA/MassDEP on May 2, 2022
  - 2022 spring sampling on May 4 and 5, 2022
- Debris Removal (AOCs 57 and 74)
  - Debris removal completed
  - Submitted responses to comments and final report on May 2, 2022
- Discarded Military Munitions (Nashua River)
  - Update at August RAB Meeting

20

ĨŦĬ

### 3 | PROJECT UPDATES & UPCOMING WORK

#### Former Moore Army Airfield Updates

- Former Fire Training Area
  - Field Sampling Plan (FSP) for additional soil and groundwater characterization approved on March 18, 2022
  - Field work pending contracting likely summer/fall 2022
- Long-Term Monitoring
  - Draft 2021 Annual Report submitted to EPA/MassDEP on May 2, 2022
  - 2022 spring sampling May 2 and 3, 2022
- Debris Removal (AOC 50)
  - Received comments on Summary Report on March 24, 2022
  - Submitted responses to comments and final report on May 2, 2022
  - Contracting for removal of additional debris discovered following the completion of field work

21

**Hri** 



